

MINUTES

Meeting: Southern Wiltshire Area Board

Place: Alderbury Village Hall, Rectory Road, Alderbury, SP5 3AD

Date: 22 February 2024

Start Time: 7.00 pm Finish Time: 9.10 pm

Please direct any enquiries on these minutes to:

Lisa Alexander(Senior Democratic Services Officer),(Tel): 01722 434560 or (e-mail) lisa.alexander@wiltshire.gov.uk

Papers available on the Council's website at www.wiltshire.gov.uk

In Attendance:

Wiltshire Councillors

Cllr Rich Rogers (Chairman), Cllr Andrew Oliver (Vice-Chairman), Cllr Richard Britton, Cllr Richard Clewer, Cllr Zoë Clewer and Cllr Ian McLennan

Highways and Transport Matters Panel

Councillor Caroline Thomas - Cabinet Member for Transport, Flooding and Street Scene

Chris Clark – Head of Local Highways

Sam Howell - Director Highways and Transport

Perry Paine – PCC's Office – Road Safety

Other Wiltshire Council Officers

Karen Linaker – Strategic Engagement & Partnership Manager Lisa Alexander – Senior Democratic Services Officer Parvis Khansari – Director Place

Total in attendance: 75

| Minute No | Summary of Issues Discussed and Decision |
|--------------|--|
| 1 | Highways and Transport Matters |
| | The Chairman welcomed those present to the meeting and handed over to the Highways Matters panel which included: |
| | Chris Clark – Head of Local Highway Sam Howell – Director Highways and Transport Perry Paine – PCC's Office – Road Safety Councillor Caroline Thomas – Cabinet Member for Transport, Flooding and Street Scene |
| | Cllr Caroline Thomas presented information on highways in Wiltshire, and the importance and impact of transport across the county. |
| | Samantha Howell gave an overview on the strategic context of the highways network in Wiltshire, noting that the Council was responsible for maintaining an extensive network of roads, public rights of way and public transport. |
| | The panel described how the highways network was funded and recent investment in recent years and going forward. Samantha Howell further outlined the significance of the Council's Local Transport Plan. |
| | Chris Clark set out the council's approach for highway maintenance and the difference between reactive and planned maintenance alongside asset management. |
| | He also touched on potholes and explained why the weather conditions over the last twelve months had been so problematic for the roads. The panel also noted the Defect Dashboard that would be further implemented over the coming months to help ensure that the Council's approach to prevention and repairs remains cost-effective and evidence led. |
| | Perry Paine from the PCC's Office noted that Road Safety was a PCC priority for investment, in the form of community speed watch teams, community speed enforcement officers and road safety officers, alongside more vehicles and state-of-the-art cameras. The Wiltshire and Swindon Road Safety Partnership was a valuable infrastructure to bring together several organisations concerned with road safety. Speed Indicator Device (SID) data was also being used to inform enforcement. Parish Councils were encouraged to form community speed watch teams. |
| 2 | Questions and Answer Session |
| | In addition to the questions which had been submitted in advance, those present |

| | were then invites to ask questions to the Panel. |
|---|--|
| | A record of the Q&A session will be published as soon as it is available, once all responses have been provided. |
| 3 | Session Summary and Next Steps |
| | A copy of the Highways Matters presentation slides are attached to these minutes. |
| 4 | <u>Apologies</u> |
| | There were no apologies for absence. |
| 5 | <u>Minutes</u> |
| | The minutes of the last meeting were presented. |
| | It was; |
| | Resolved: |
| | The minutes of the meeting held on 7 December 2023 were agreed as a correct record and signed by the Chairman. |
| 6 | Declarations of Interest |
| | There were no declarations of Interest. |
| 7 | National Highways A360 closure |
| | The Board received a presentation from Ken Marshall, Project Manager on the National Highways A303 Tunnels Team. |
| | The presentation touched on reasons for the planned works for the A303 project, which included improvements to congestion, delayed journey time and rat running, leading to low productivity. |
| | The A303 ran through the middle of a World Heritage Site, part of the management plan would like to see the road gone from the side of Stonehenge. In addition, Winterbourne Stoke village was currently cut in half by the A303, so the planned improvements would provide better quality of life for the villages that were currently impacted by the rat runs going through them. |
| | The A303 was the largest road down to the southwest, used by vast amounts of traffic travelling to tourist locations. Speeding up journeys would boost the local economy and improve journeys. |
| | Preliminary works were due to start in April 2024, taking approximately 1 year. A timeline of works was included within the presentation slides. |

The A360 closure:

- Scottish and Southern Electricity Networks (SSEN) would be carrying out essential works along the A360 to install high voltage cables to provide a power supply to a construction compound.
- Temporary A360 closure from Longbarrow junction south towards The Avenue roundabout from mid-April to mid-July 2024
- The A360 would remain open to residents and businesses
- Diversion route (via A345) and temporary weight limits; signage to inform road users
- Information website managed by SSEN would go live ahead of start of the works
- Community engagement communications, including letter drops, face-to-face meetings, and a central information/complaints line.

Public Information Events would take place on the following dates:

- Saturday 9 March South Newton & Wishford Village Hall, 10am to 4pm
- Monday 11 March, Shrewton Village Hall, 11am to 4pm
- Tuesday 12 March, Durrington Village Hall, 11am to 6pm
- Friday 15 March, Antrobus House, Amesbury, 11am to 7pm

The following questions and comments were then received:

- How long would the A360 be closed for?
 Answer: For 3 to 4 months.
- What method would be used to make the tunnel?
 Answer: A giant bore machine.
- If you had been able to get on with the project what would the cost have been as to the cost now after a judicial review?

 Answer: I do not have the data for that. We were due on site in 2021, that was delayed to 2023. The cost of the entire scheme was £1.7b.
- What monitoring would be undertaken to track the other routes people were using during the closure?
 Answer: Traffic modelling was based on the flows normally seen. A large amount of traffic from the Devizes area would divert to the A342, some difficulty would be that the local residents who know the area would use other routes.
- If the alternative routes people use become damaged, who would pay to repair them?
 - Answer: The repair costs for damage to other roads would be incurred by us.

A copy of the presentation slides are attached to these minutes.

8 Area Board Funding

The Board noted the budgets remaining for allocation at the meeting, which included £4,000 of unspent ringfenced money, allocated during a previous meeting.

Representatives in attendance gave a brief overview of their project followed by any questions by the Board.

Area Board Initiatives:

<u>Cllr Richard Britton – Researching possible youth activities in Alderbury £500</u>

Cllr Britton moved the motion to award in full. This was seconded by Cllr Ian McLennan.

Decision

Area board Initiative to research youth activities in Alderbury was awarded £500 towards the project.

Reason – The application met the Community Area Grants Criteria 2023/24

<u>Karen Linaker, Strategic Engagement & Partnership Manager – Southern</u> Wiltshire Community Area Youth Forum £500

Cllr McLennan noted that he would like to see the Board return to the model where local youth groups and young people were invited to assess Youth grants and make recommendations to the Board.

Cllr Rich Rogers moved the motion to award in full. This was seconded by Cllr Zoe Clewer.

Decision

Area Board Initiative for the Southern Wiltshire Community Area Youth Forum was awarded £500 towards the project.

Reason - The application met the Community Area Grants Criteria 2023/24

Young People Grants:

Alderbury Football Club – new goals, requested £1832.40

As there were no representatives for the application in attendance, the Board deferred consideration of the application until the next meeting, with the hope that someone could attend to speak on the project.

Decision

The application from Alderbury Football Club was deferred.

<u>Reason</u> – To allow for a representative to be in attendance to speak to the project and answer any questions.

Old Sarum Youth Club - The Youth Club, requested £1560

The Applicant Katrina Watson, and four of the young people from the youth club, all spoke in support of the project.

Cllr Andy Oliver moved the motion to award in full. This was seconded by Cllr Ian McLennan.

Decision

Old Sarum Youth Club was awarded £1560 towards the youth club. <u>Reason</u> – The application met the Community Area Grants Criteria 2023/24

Delegated Funding:

There were no awards of delegated funding since the last meeting.

Information links: Area Board Grants & Grants Criteria

9 <u>Local Highways and Footpath Improvement Group (LHFIG) Update</u>

The Board considered the report and funding recommendations arising from the last LHFIG meeting held on 6 February 2024.

It was;

Resolved:

To approve the LHFIG funding recommendations to the following schemes:

- 4e Winterslow Road, Porton Dropped Kerb £4,125
- 4h Grove Lane Redlynch pedestrian hazards £1,463
- 4i Broken Cross Laverstock & Ford PC safety improvements £679
- 4o The Croft Newton Toney footway an

Presentation Slides

Highways Matters Southern Wiltshire

22nd February 2024

LIVE·WORK·INNOVATE



5

Agenda and Housekeeping

- 1. Welcome and Introduction Chair
- 2. Highways Matters Presentation
- 3. Update from Office of Police and Crime Commissioner
- 4. Q&A

LIVE-WORK-INNOVATE

Wiltshire Council

Wiltshire context

Modern transport has transformed our society and economy. It has enabled us to take advantage of a wide range of dispersed opportunities and to keep in contact with family and friends. Advances in road haulage and distribution methods have stimulated economic growth by helping to provide us with unparalleled consumer choices, a 24-hour society and just-in-time deliveries.

At the same time, however, our reliance on the private car and the lorry has led to busier and more congested roads. This, in turn, has resulted in fewer people keeping healthy through walking and cycling, increased concerns with regard to noise and other community aspects, accessibility issues for people who rely on public transport, and significant environmental impacts such as air pollution and climate change.

So, while transport can be viewed as simply a 'means to an end' (i.e. it just gets us from A to B), in reality it's a key element of a modern society with impacts on the economy, climate change, people's health, social exclusion, street scenes and the countryside.

LIVE·WORK·INNOVATE



7

Wiltshire Context

- The highway network roads, bridges and related infrastructure – represents the Council's largest and most valuable public asset with a replacement value of over £5 billon.
- Over 2,800 miles of roads, and extensive public rights of way network;
- Extensive public transport network, which we have sustained despite financial challenges and changing travel patterns



LIVE-WORK-INNOVATE

Wiltshire Council

Asset Management - some numbers







50,000 street lights and 6000 sign lights

65 signal controlled junctions

145 signal controlled pedestrian crossings







293 Belisha beacons

981 highway bridges

85000 road gullies

LIVE·WORK·**INNOVATE**



9

Investment in our network

Highways Maintenance Fund - £21m Additional £3.6m pothole fund Integrated Transport Funding - £2.1m Bus Service Improvement Plan - £4.2m Local Electric Vehicle Infrastructure - £4.7m

Additional Investment by Wiltshire Council - 2022

- £150,000 pa over three years to tackle fly-tipping
- £200,000 per year for next three years for white-lining
- £333,000 per year to help prevent flooding, directed to gully cleaning

Withhird businesses and Connect businesses an





2023

- £500,000 for signing strategy
- £510,000 for flyposting removal and enforcement, litter picking rural highways, cleaning multi-story car parks and communications

2023/24/25 - additional £10m for preventative maintenance 2023/24/25 - additional £5.228m from cancellation of HS2





Local Transport Plan

- The Local Transport Plan sets the framework for maintaining and improving transport in Wiltshire;
- It needs to align to our Local Plan Review and will help deliver Wiltshire Council's Business Plan priorities for transport across the County;
- We will be undertaking consultation on 'issues and options' towards the end of the year. Key themes will include:
 - Road Safety;
 - Public Transport;
 - Car Parking Strategy;
 - Freight;
 - Active Travel
 - Decarbonisation.



Wiltshire Council

LIVE-WORK-INNOVATE

11

Public Transport Review - consultation

- · Aim is to help shape future bus policy and priorities for support
- Will help ensure we are providing value for money whilst delivering on Business Plan priorities and objectives of the National Bus Strategy
- Bus market has changed since COVID 19 lower patronage levels
- · Driver shortage and inflationary pressures
- Stakeholder consultation June 2023 163 responses
- Wider public consultation until November 10th
- · Over 1000 responses to date
- Aim for a new policy and network for implementation from April 2024
- · https://wiltshirebusreview.commonplace.is/



LIVE·WORK·INNOVATE

Wiltshire Council

Local Issues

- Highway Maintenance
- Flooding

-

LIVE·WORK·**INNOVATE**



13

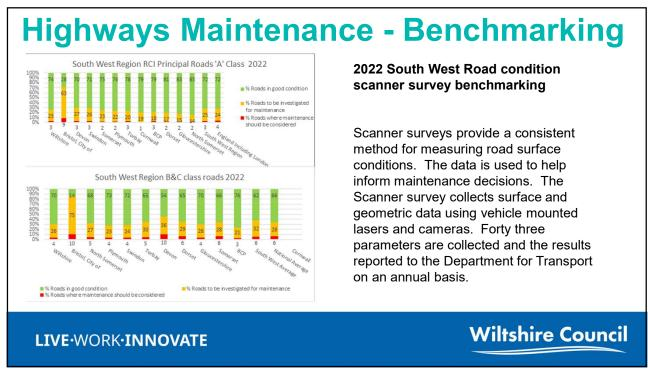
Highways Maintenance

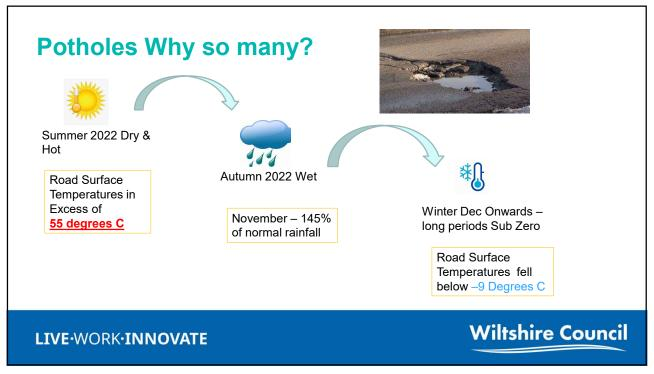
Highways maintenance typically refers to the upkeep and repair of public roads, pavements, and other related infrastructure. This can include tasks such as filling potholes, resurfacing roads, repairing bridges, road signs and markings, traffic signals and street lights.

- 1. Reactive maintenance: This approach involves responding to issues as they arise, such as repairing potholes or replacing damaged signs. Reactive repairs are primarily driven from our scheduled inspections but also public reports such as via the MyWilts app. When assessing defects, we apply intervention levels as laid out in our Highways Inspection Manual in other words, we prioritise the response based on specific safety criteria.
- 2. Planned maintenance: This approach involves scheduling regular maintenance tasks to prevent issues from arising in the first place or getting worse. For example, regular road resurfacing or bridge inspections to identify and address issues before they become more serious.
- **3. Asset management**: This approach involves taking a long-term view of highways maintenance, and involves evaluating the condition of roads and infrastructure and prioritizing maintenance tasks based on factors like condition, safety, cost, and rate of deterioration.

LIVE·WORK·INNOVATE

Wiltshire Council





Interim Repair

- · Undertaken to keep road safe
- · Can provide a durable repair
- Enables more extensive repairs to be programmed efficiently

Permanent Repair

- · Failed Area Cut out using a mini planer
- Reinstated using "hot" material hand laid







LIVE·WORK·INNOVATE

Wiltshire Council

17

Innovation — Defect dashboard P1 -4 Defects, 1 April 2023 to Present Willshire Council P1 -4 Defects, 1 April 2023 to Present Willshire Council P1 -4 Defects, 1 April 2023 to Present Willshire Council P1 -4 Defects, 1 April 2023 to Present Willshire Council P1 -4 Defects, 1 April 2023 to Present Willshire Council P1 -4 Defects, 1 April 2023 to Present P1 -4 Defects, 1 April 2023 to Present

Flood Prevention

- · A & B Roads Gullies Emptied Annually
- · Along with around 5500 gullies classed as High Risk
- · Remaining Gullies emptied on a 3 year cycle
- Grips cut annually



Tractor Mounted Grip Cutting Head



Gully Tanker/Vactor

LIVE-WORK-INNOVATE



19

Local Highway & Footway Improvement Group (LHFIG)

- 18 Groups across the County aligned to the Area Boards.
- LHFIGs exist to enable local communities to raise local highway issues, prioritise them, and provide a mechanism for these issues to be addressed.
- The Groups have an annual funding allocation to allow delivery of solutions.
- Representation at the Group is through Parish & Town Councils.
- · Lots of detail on the Wiltshire.gov website on the Highways pages.

Southern Wiltshire LHFIG

- Current budget £65,099. Commitments £42,515
- · 29 live projects

LIVE·WORK·INNOVATE

Wiltshire Council

Local Highway & Footway Improvement Group (LHFIG)

LHFIGs can fund the following:

Pedestrian improvements: including dropped kerbs, new footways, substantive improvements to existing footways, pedestrian crossings (including assessments).

Cycle improvements: new cycle paths, cycle parking / storage.

Bus infrastructure: new and replacement Shelters (subject to agreement on future maintenance liability), bus border kerbs, bus stop road markings.

Traffic signing: new and replacement signs (including signposts), street name plates, village gateways.

New road markings: new and replacement of existing markings.

Speed limits: assessment and implementation.

Waiting restrictions: assessments and implementation.

Footpath improvements: styles, gates, surface improvements to rights of ways (council maintainable only).

Drainage: minor improvements, new gullies.

Street lighting: new installations.

Traffic management measures: including Sockets and posts for SID (Speed Indication Device) equipment.

LIVE-WORK-INNOVATE



21

Parish Steward Scheme

- Our team of Parish Stewards are specially trained to complete small-scale discretionary local highways priority works to town and parishes.
- There are 18 Parish Stewards, one for each community area, who work with representatives in their parishes to ensure all work requests are clear and are logged for review before they start the work. We also have a support gang that works with the Parish Stewards on larger-scale projects, based on demand.
- Tasks include proactive and reactive works. For example, verge siding out, vegetation clearance, pothole repair, drain and gully clearance.

LIVE-WORK-INNOVATE

Wiltshire Council

Verge and litter clearance – extra funds

- Grounds maintenance and street cleansing in the area is the responsibility of Wiltshire Council and has received an extra investment of £0.3m this year.
- Enforcement resources are being increased to tackle the issues of fly posting, fly tipping and rural littering.
- Loan cleaning equipment is provided by the council's street cleaning contractor, idverde, to town and parish councils to support community events.
- Idverde are also available to support community groups with street scene improvement works.
- 'We're Targeting Fly-Tippers' and 'Don't Mess with Wiltshire'

LIVE·WORK·**INNOVATE**



23







Wiltshire and Swindon Road Safety Partnership

Perry Payne









#FATAL5 education











One of the largest forms of distractions is mobile phone use.

It's illegal to use a handheld mobile phone while driving a motor vehicle on the roads in the UK.

Even using a hands-free option can incur penalties if your driving is deemed to be dangerous.

The police have the right to stop you if they think you're distracted and not in control of your vehicle, and you can be prosecuted.

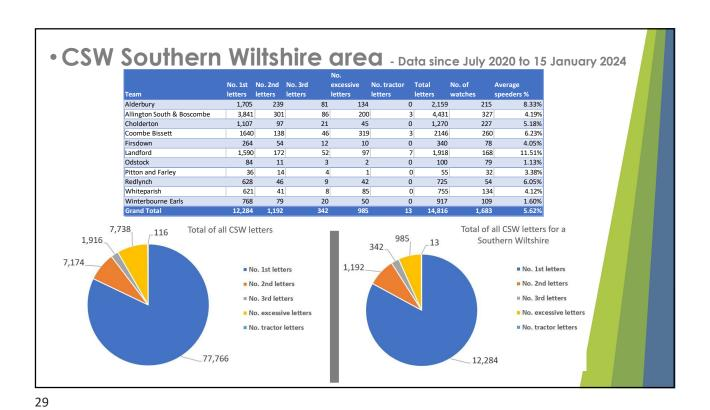
You can use a hand-held phone when:

- · you're safely parked and engine off
- you need to call 999 or 112 in an emergency and it's unsafe or impractical to stop
- you're making a contactless payment in a vehicle that is not moving, for example at a drive-through restaurant
- you're using the device to park your vehicle remotely



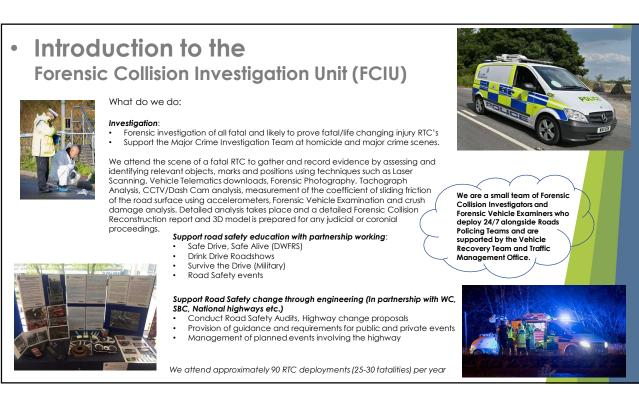
27



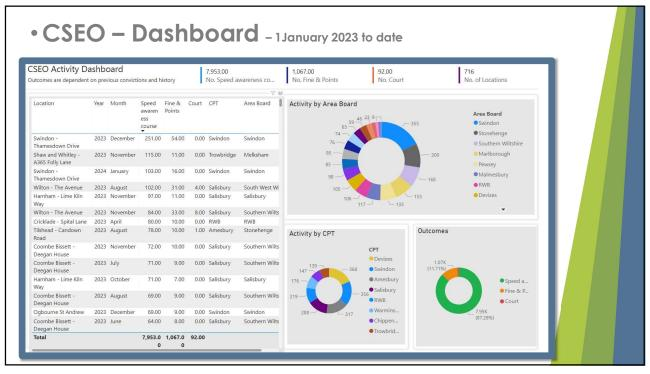


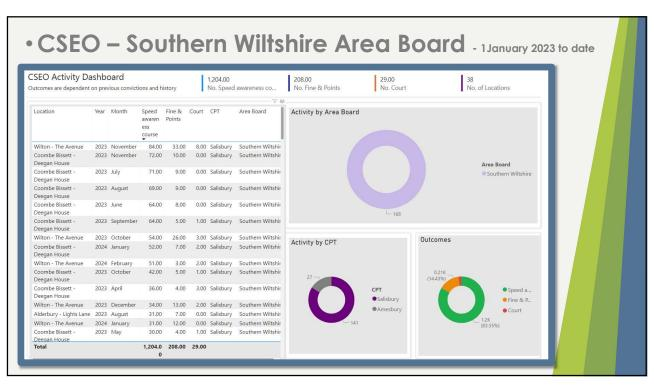
Title
Britford - A338 High Road (South of Lower Road)
Britford - A338 High Road
Britford - A338 High Road
Britford - A338 High Road (South of Lower Road)
Britford - A338 High Road
Britford Salisbury A338 Downton Road
Cholderton - Grately Road
Comble Bisset A345 Salisbury Road
East Grimstead - C239 Long Drove
Ford - Spire View
Hamptworth - C44 Hamptworth Road (outside thatched cottage)
Hamptworth - C44 Hamptworth Road (outside thatched cottage)
Hamptworth - UC Lyburn Road Hamptworth Could Hamptworth - UC Lyburn Road
Landford - 83079 Lyndhurst R do NORTH
Landford - 83079 Lyndhurst R do NORTH
Landford - 83079 Lyndhurst R do NORTH
Landford - C332 Whiteshoot Hill (lest Bound)
Lover - Whiteshoot Hill (west bound)
Lover - G327 Whiteshoot Hill (lest Bound)
Lover - G327 Whiteshoot Hill (lest Bound)
Pitton - C321 White Hill East Side of Pitton
Pitton - C321 White Hill (North)
Pitton - Townsend
Pitton - Wist Hill (North) Survey start of 04/02/2023 04/02/2023 04/02/2023 24/06/2023 01/02/2022 21/06/2023 11/09/2023 11/09/2023 11/09/2023 11/09/2023 11/09/2023 11/09/2023 11/09/2023 11/09/2023 11/09/2023 11/09/2023 11/09/2023 11/09/2023 11/09/2023 Traffic surveys – 36.5 37.62 37.62 40.7 25.7 33.0 27.4 39.1 38.7 36.1 11/09/2023 11/09/2023 30.8 33.8 07/12/2023 07/12/2023 38.7 41.1 07/12/2023 20/01/2023 39 24.7 26.1 04/07/2023 04/02/2023 04/02/2023 12/06/2023 04/02/2023 04/02/2023 Speed education No further action Pitton - Townsend Pitton - White Hill (North) Pitton - White Hill (South) 14/11/2023 13/11/2023 31.9 Porton - Idminston Road Porton C228 Winterslow Road 045-009 04/02/2023 30.5 34.7 Porton C228 Winterslow Road 045-009
Redlynch
Redlynch
Redlynch
Redlynch - Forev Lane
Redlynch - The Ridge
Redlynch - The Ridge
Redlynch Forev Lane
West Grimsted - Windwhistle Ln
Whiteparish A27 Brickworth Road
Winterbourne Gunner - C285 Gomeldon Road
Winterbourne Gunner - C285 Fortway
Woordfalk - Raigon The Ridge No further action Speed education 23/01/2022 11/06/2022 33.03 35.87 11/06/2022 23/01/2022 35.87 37.78 Speed education No further action 11/06/2022 13/11/2023 35.87 04/07/2023 37.3 38.1 07/12/2023 45.0 37.78 33.03 12/06/2023 Woodfalls - B3080 The Ridge Woodfalls - B3080 The Ridge (South of Lodge Grove) 23/01/2022 23/01/2022















The Wiltshire and Swindon Road Safety Partnership



Wiltshire Council

3 Christmas Drink Drive Public Engagement Events

3 Car Child Seat Check events. 124 seats check and approx. 60% required adjustment. (Further events planned 16-18 April 2024. Venues TBC).

Since September 2023

1300 Children trained to Bikeability level 1&2

3166 primary school children trained in Walk Safe programme

53 children trained on Scootability

4 Drive Plus Assessments for older drivers

3 subsidised drivers through the Pass Plus scheme

Working regionally regarding rural road safety and agricultural vehicles

Just taken delivery of 10 VR360 headsets funded by Wiltshire Public Health to deliver older driver workshops.



37



The Wiltshire and Swindon Road Safety Partnership



Dorset and Wiltshire Fire and Rescue Service

Assisted in car seat checks (1 venue)

Assisted in Operation Close Pass (1 venue)

General Road Safety Community Event (1 Venue)

Assisted with Drink Drive campaigns

Supported Hills Group with Road risk presentation to Wiltshire Occupational Health and safety Association

Presented Safe Drive Stay Alive to 2282 students

360 VR sets used for 75 students

Survive the Drive presented to 4228 military personnel







The Wiltshire and Swindon Road Safety Partnership



Emerging Issues

The Group carries out continuous analysis of what's happening in Wiltshire and Swindon and one thing we're starting to notice is pedestrian distraction, often due to use of their mobile phones.

People are walking into the road without properly looking for the risk having been completely distracted by their phones.

It would be helpful if you could perhaps mention this to family and friends and just ask them to be particularly vigilant.





39

Thank you for listening.

There will time for questions from the floor;

All questions received, in advance and this evening, will be responded to;

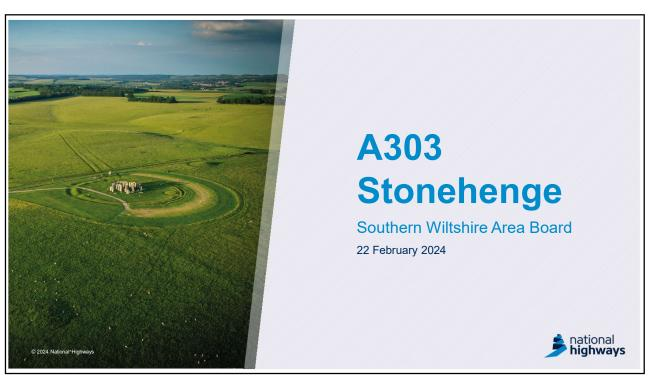
Answers will be made available on our website.

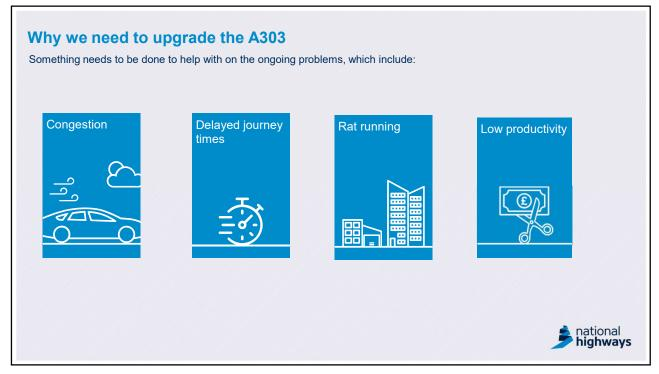
LIVE-WORK-INNOVATE

Wiltshire Council









The current problems



26,000 vehicles travel past every day – one every 3 ½ seconds. Traffic is expected to increase by a further 25% over the next 20 years



The south west was the UK's most visited region in 2017, with more than 21 million domestic visitors (69% more than London). 72% of visitors to the south west come from outside of the region



The landscape is blighted by the constant noise and sight of traffic and the road – which cuts the WHS in two and directly affects almost ¾ of its scheduled monuments



Productivity across the south west is 24% below the national average



One village community is completely cut in two by the A303. Other communities are affected by rat running traffic trying to avoid congestion on the A303



Each year, on average, there are 15 people seriously injured in traffic collisions on the A303 near Stonehenge. 2/3 of the accidents happen within sight of the Stonehenge monument



45

Economic growth

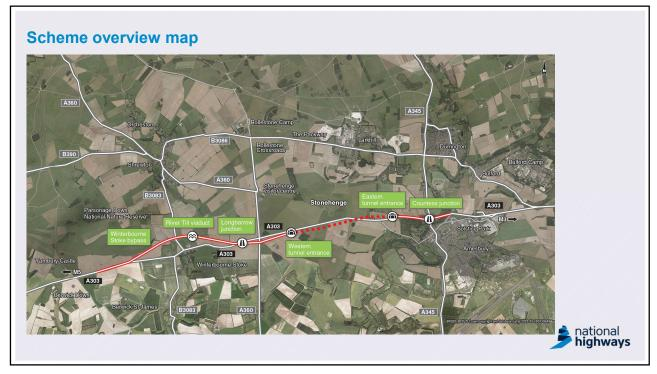
Tourism spending in the south west is £4.5bn

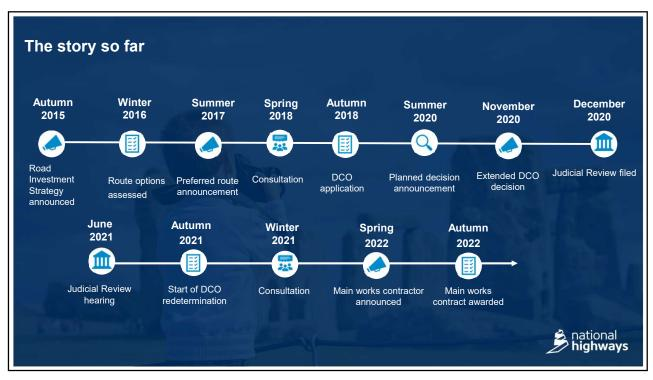


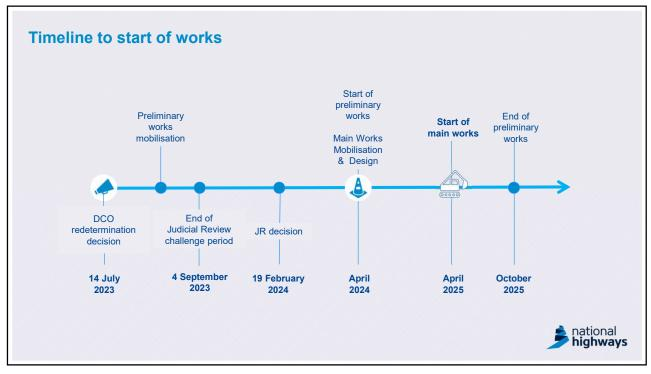












Latest update

• Legal challenge from Save Stonehenge World Heritage Site was submitted. Included eight proposed grounds, with broad themes including:

Calls for a re-examination, and challenges around the making of the new DCO by redetermination

The claim that the Secretary of State has not considered the views of UNESCO The claim that the Secretary of State failed to consider alternatives, referencing F010 Failure to meet legal and policy requirements re: climate change and carbon

- National Highways' response to the challenge submitted to the High Court on the 19 September 2023.
- High Court hearing held 12-14 December 2023.
- Positive outcome received 19 February we now await conclusion of the legal proceedings before taking the next steps.



51

Planned A303 works Summer 2024 • Ecological works at Parsonage Down • Archaeological mitigation Autumn 2024 • Installation of water main in Till Valley • Highway improvement works at: - Rollestone Crossroads - Allington Track - Equinox Drive Summer 2025 • Highway improvement works to A3028 Double Hedges junction Winter 2025 • Central barrier works on A303 near Solstice Park

Preliminary works overview 1. North of Winterbourne Stoke - ecology, archaeology, oil pipeline diversion 2. Till valley through to Longbarrow - ecology, archaeology, install water main, construct temporary substation. 3. East of Solstice Park — work to construct new link to replace Allington track, archaeology, 4. Rollestone corner — archaeology, reconfigure junction 5. Longbarrow south of A303 - archaeology Releatone Camp Parsonage Down National Nature Reserve National Nature Reserve Western section Western section Eastern section Eastern section

A360

53

- Scottish and Southern Electricity Networks (SSEN) will be carrying out essential works along the A360 to install high voltage cables to provide a power supply to the construction compound
- Temporary A360 closure from Longbarrow junction south towards The Avenue roundabout from mid-April to mid-July 2024
- · A360 will remain open to residents and businesses
- Diversion route (via A345) and temporary weight limits; signage to inform road users
- Information website managed by SSEN will go live ahead of start of works
- Community engagement communications, including letter drops, face-to-face meetings, and central information/complaints line



Meet the Project Team

Public Information Events

- Saturday 9 March, South Newton and Wishford Village Hall, Stoford, Salisbury, SP2 0PJ between 10am and 4pm
- Monday 11 March, Shrewton Village Hall, Recreation Ground, The Hollow, Shrewton, SP3 4JY between 11am and 4pm
- Tuesday 12 March, Durrington Village Hall, High Street Durrington, SP4 8AD between 11am and 6pm
- Friday 15 March, Antrobus House, Edmund Hall, 39 Salisbury Road, Amesbury, SP4 7HH between 11am and 7pm



55

Find out more



www.nationalhighways.co.uk



X @HighwaysSWEST



(i) @nationalhways



National Highways

